Belize

Travel by Bus Summer of 2005

Dr. Amy Owen

Location Central America Mainland Caribbean Rimland



History

- Formerly "British Honderas"
- British Colony
- Became independent nation within Commonwealth in 1981
- Member of Caribbean (CARICOM)
- Considers itself culturally both Central American and Caribbean

Economy

- Adopted US dollar
- Tourism largest industry: best to use guides and tip them!
- Agricultural sector is important for subsistence
- Growth 3.8%: growing trade deficit and debt
- Unemployment: 9.4%
- Poverty: 33%
- Good lifestyle and harmonious ethnic relations

Demographics

- Population: 200,000
- Racially diverse and mixed (Belizean)
- Mestizo 50%
- Creole 25%
- Mayan 11%
- Garifuna
- Mennonite
- South Asian
- "Expats" from everywhere

Mennonites





AnaBaptist

Reject Modern Culture

Off the Grid

Hurricanes

"Hattie" destroyed Belize City in 1961

Capital moved to Belmopan.

 "Mitch" (1998) damaged Barrier Reef killed 11,000 people, 8,000 missing

Reef second longest in world.

Languages

- English
- Spanish
- Creole and Caribbean Trade Language

 All of these spoken everywhere – highly multilingual people.

"Rough Tourism"

- Little infrastructure
- Minimal and inexpensive accommodations
- Electricity unpredictable
- Bus travel inexpensive, old "Bluebirds"

My Itinerary:

- Jungle and Beach "Surf and Turf"
- \$30/Day for 45 days

Districts




- 1. Belize
- 2. Cayo
- 3. Corozal
- 4. Orange
- 5. Stann Creek
- 6. Toledo

Arrival District 1: Belize

- Belize City
- Port of entry for tourists
- High murder/crime rate
- 6 murders a month, many by gun

Cruise ship access to Mayan
 Ruins, jungle walks and dive sites















District 2: Cayo

- Gateway to "Jungle Treks"
- "Extreme" Day Tripping

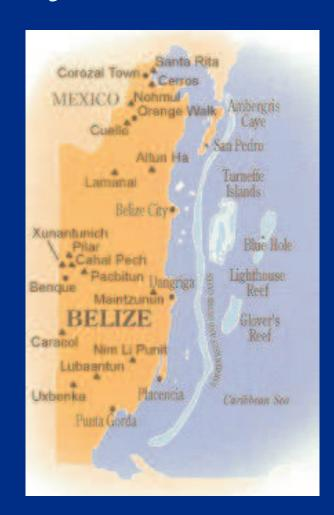
- Mayan Ruins
- Caving and Rafting
- Horseback riding and jungle hiking



Ruins near Cayo


- Xunantunich
- Cahal Pech

Carocol least accessible Tikal across border



Xunantunich

- Ceremonial Center
- Plazas, Temples and Palaces (Castillo)
- Architecture built to embody Mayan
 Spirituality 13 Heavens (7 "days", six
 "nights", 9 Underworlds, 20 based system
 for cycles of time




Another Fine Photo by Ray Scott

Mopan Ferry










Stelae

Mayan Characters and "Day Signs" Of Calender,

Predictions and Historical record over 5,000 years


18 Rabbit at Copan






Actun Tunichil Muknal ATM Cave


- Caves part of Mayan underworld
- Burial and ritual site
- Hour hike through jungle
- Three stream crossings
- Cave underground swimming
- Cave climbing without ladders or safety ropes
- Six hour Trek



Cave entrance



Curtain Stalactites



Crystal Maiden

Blue Morpho Butterfly House














Mayan Artist

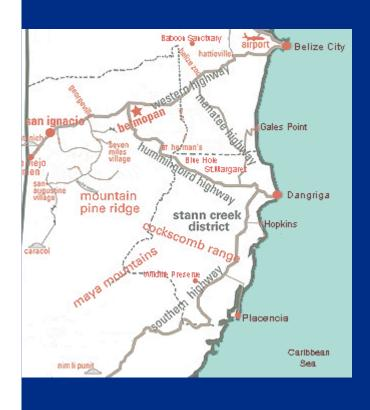


Market Day





Hummingbird Highway









Stann Creek

Dandriga and Garifuna
 Communities

Placencia

Caye Caulker



Garifuna

- Known also as "Black Caribs"
- Carib group: Venezuelan Indians and Africans from slave boat crashes
- Men and women have different languages





Dangriga




















Swimming with Fish, Rays, Sharks, Dolphins and Turtles























Caretaker





Aftereffects..

Human Botfly









Summer 2008

